



VOLUME 6 - APPENDIX SECTION 6.9 – GREVET-CHAPAIS RAILWAY BRIDGE INSPECTION



Consultant Reference: LGA-1-GN-F-FRN-RT-0006_00_Appendix6.9 **2023-0**4-14



Stantec DESFOR SYSTIA







Inspection Chapais – Summary

91.0 Chapais O'Sullivan River LAT. N 49.24208 Long. W 76.27592 Type 3 DPG (Length 186 feet height 22 feet)

Level crossing 100 meters North end of bridge.

Wingwalls required on both abutments both sides of bridge for bank stability.

Borehole's locations

Borehole 1 Lat. N.49 .2191 min. Long W.76 27596 min.
Borehole 2 Lat. N.49 .24192 min Long. 76 27589 min.
Borehole 3 Lat. N.49 .2422 min Long. W. 76 27599 min.
Borehole 4 Lat. N. 49.24224 min Long. W. 27597 min.

Steel rating required.

Rating of both abutments and piers and backwall on both piers to be evaluated for capacity. All bridge seats require minor repairs and cleaning.

Efflorescence active on both piers.

Bridge decks need replacement and walkways with refuge bays to be installed both sides. Existing bridge ties are 10 x 12 x 13 feet.

Cleaning of the whole structure and trees and rush cutting required.

Hydraulic study to be done specially at pier number 2.

Note – Swallow bird nest underneath span # 2 underneath left girder.



File number	Contract number
91.0 Subdivision Chapais	158100425



Number P-158100425-14/09/21-641-YR Date (AAAA-MM-JJ) 14/09/2021

Location 91.0 Chapais

Remarks Deck view toward the North. Level crossing 100 meters North end.




Number P-158100425-14/09/21-642-YR Date (AAAA-MM-JJ) 14/09/2021

Location Southeast corner.


Remarques Wingwalls to be installed on both sides each abutment



File number	Contract number
91.0 Subdivision Chapais	158100425



Number	P-158100425-14/09/21-643-YR	Date (AAAA-MM-JJ)	14/09/2021
Location	View East side looking North		
Remark			



Number	P-158100425-14/09/21-646-YR	Date (AAAA-MM-JJ)	14/09/2021
Location	View West side looking North		
Remark			





Number P-158100425-14/09/21-649-YR Date (AAAA-MM-JJ) 14/09/2021

Location Pier # 1 West side

Remark Minor repairs to be completed on the nose of both piers



Number P-158100425-14/09/21-651-YR Date (AAAA-MM-JJ) 14/09/2021

Location North abutment.

Remark Cleaning and minor repairs on bridge seats on both abutments and piers





Number

Location

Remark

Inspection Chapais - Photography





		\/ D 0 :	T .
7.5	Statistical Trovic	note in ano piotai	v i
View looking Northwest. Route 113 visible in this picture.			
	0/21 0 10 111	2 410 (7 5 5 7 111111 00)	11/00/2021



Inspection Chapais – Summary

101.8 Chapais Subdivision.

Bachelo River
1 TIM 1 BM 1 DPG 1 BM 3 TIM.

Total length 158 feet, height 21 feet.

GPS Location. N-49 29970 min. W-76 18063 min.

Timber spans 1 and 2 including spans 6, 7 and 8 to be replaced due to their poor condition. Stingers are 10 inches X 18 inches don't meet loading capacity for proposed railroad classification.

Load capacity study required for both beam spans and DPG spans.

Bridge ties need replacement and new walkway with refuge bays to be installed on both sides. Note: ties on beam span are 10" x 10" x 12' and 10" x 12" x 13' on DPG.

Boreholes will be required at the following locations: Location # 1 N-49 29968 min W- 76 18081 min

Location # 2 N-49-29968 min W-76 18076 min

Location # 3 N-49 29973 min W-76 18052 min

Location # 4 N-49 29973 min W-76 18048 min



File number	Contract number
101.8 Subdivision Chapais	158100425



Number	P-158100425-14/09/21-667-YR	Date (AAAA-MM-JJ)	14/09/2021
Location	101.8 Chapais Bent # 6		
Remark	Note the rotted pile in the center. Typic	cal in many locat	ions on all the bents.



Hamber	1 100100420 14/00/21 000 110	Date (AAAA-WIW-55)	1-7/03/2021
Location	Span # 6		
Remarques	Cap beam not centered on piles		




File number	Contract number
101.8 Subdivision Chapais	158100425























Location	101.8 Chapais	
	101.0 Chapais	
Remark L	Looking East	

Yvon Roy Senior Techn.

Picture taken by:



Inspection Chapais – Summary

104.1 Chapais Subdivision 6 Timber spans. Length 90' Height 12'

> GPS Location N-49 30357 min W-76 15029 min

Bridge to be replaced with 2 -100 feet TPG due to the limited clearance due to the existing bridge only 12 feet high.

Most cap beams on this bridge are showing signs of crushing and most piles sound hallow when tapping with hammer. There are also many piles with cracks in them.


Also existing 10" x 18" stringers cannot carry the load capacity for the new suggested railway standards.

Bore hole location for new bridge. Number 1 N-49 30355 min. W-76 15038 min.

Number 2 N-49 30360 min. W-76 15014 min.



File number	Contract number
104.1 Subdivision Chapais	158100425



 Number
 P-158100425-14/09/21-684-YR
 Date (AAAA-MM-JJ)
 14/09/2021

 Location
 104.1 Chapais

 Remarks
 Deck looking North




Number P-158100425-14/09/21-687-YR Date (AAAA-MM-JJ) 14/09/2021

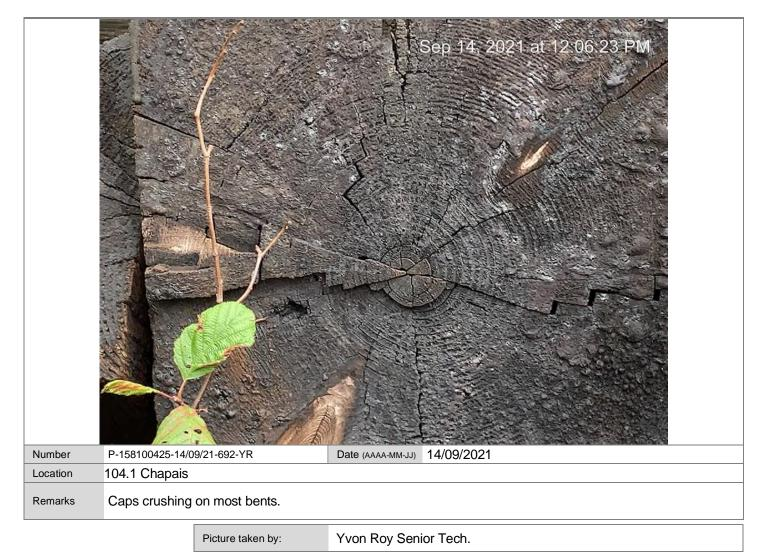
Location 104.1 Chapais

Remarks West side looking South. Notice debris against the bridge. Caps are soft and starting to crush



File number	Contract number
104.1 Chapais	158100425









Number

Location

Remarks

Inspection Chapais - Photography









 Number
 P-158100425-14/09/21-686-YR
 Date (AAAA-MM-JJ)
 14/09/2021

 Location
 104.1 Chapais

 Remarks
 Looking West

Number Date (AAAA-MM-JJ)

Location

Remarks



Inspection Chapais – Summary

105.6 Chapais Subdivision Bachelo River 7 TIM spans Length 104' height 21

> GPS Location N-49 3574 min W-76 13160 min

Bridge need be replaced with 2-85' DPG spans, 2 new abutments and 1 pier. The majority of timber piles sound hallow when tapped with hammer. All stringers are 10"x18" not meeting load capacity.

Sol instability underneath span # 2.

Borehole locations.

Location # 1 N-49 30571 min W-76 13165 min

Location # 2 N-49 30579 min W-76 13149 min.



File number	Contract number
105.6 Chapais Subdivision	158100425



 Number
 P-158100425-14/09/21-697-YR
 Date (AAAA-MM-JJ)
 14/09/2021

 Location
 105.6 Chapais

 Remark
 Looking North



Number	P-158100425-14/09/21-698-YR	Date (AAAA-MM-JJ)	14/09/2021
Location	105.6 Chapais		
Remark	Sol instability underneath span # 2		



File number	Contract number
105.6 Subdivision Chapais	158100425



Number P-158100425-14/09/21-699-YR Date (AAAA-MM-JJ) 14/09/2021

Location 105.6 Chapais

Remark Underneath bridge looking North



Numéro P-158100425-14/09/21-700-YR Date (AAAA-MM-JJ) 14/09/2021

Localisation 105.6 Chapais

Remarques East side looking West




Number

Location

Remark

Picture taken by:

Inspection Chapais – Photography





Yvon Roy Senior Tech



Number


Location

Remark

Picture taken by:

Inspection Chapais – Photography





Yvon Roy Senior Tech



Inspection Chapais – Summary

118.8 Chapais Subdivision. 3 TPG, length 75' height 16'

GPS Location: N-49 33044 min W-75 56719 min.

Back walls both ends leaking ballast. Replace with deeper backwalls and install wingwalls on all four corners.

Ballast to be removed and replaced with new ballast due to mud fouled. Before installing new ballast, the deck should be waterproofed with proper membrane.

Piles should be evaluated at the waterline due to some signs of corrosion with the possibility of encasing in concrete.

Beaver dam should be removed ASAP

Install walkway on both sides.


Core drilling required at the following locations.

Borehole # 1 N-49 3041 min W-75 56728 min.

Borehole # 2 N-49-33049 W-75 56709



File number	Contract number
118.8 Chapais Subdivision	158100425





a	king underneath backwall	
	Picture taken by:	Yvon Roy Senior Tech




Number

Location

Remark

File Number	Contract number
118.8 Chapais	158100425









 Number
 P-158100425-14/09/21-716-YR
 Date (AAAA-MM-JJ)
 14/09/2021

 Location
 118.8 Chapais

 Remark
 West side looking South

Number	Date (AAAA-MM-JJ)	
Location		
Remark		

Picture taken by: Yvon Roy Tech. Senior



Inspection Chapais – Summary

122.3 Chapais Subdivision Opawica Lake 1 2 DPG spans length 139' height 20'

> GPS Location N-49 34274 min W-75 52465 min

Core sample at pier to determine the quality of concrete.

Hydraulic study to determine if pier requires more protection and possibly an extra concrete envelop at the base.

Signs of scouring at both abutments.

Backwall crack at the center on the East abutment. Possibility to repair with epoxy injection.

All bridge seats and steel to be cleaned out.


Install new deck and walkway with refuge bay both sides. Existing ties are 10" x 12" x 13'

Borehole to be done at the base of pier. Borehole location

N-49 34273 min W-75 52458 min



File number	Contract number
122.3 Chapais Subdivision	158100425



 Number
 P-158100425-14/09/21-720-YR
 Date (AAAA-MM-JJ)
 14/09/2021

 Location
 122.3 Chapais

 Remark
 East side looking North




Number P-158100425-14/09/21-721-YR Date (AAAA-MM-JJ) 14/09/2021

Location South abutment East side

Remark



File number	Contract number
122.3 Chapais Subdivision	158100425






Picture taken by: Yvon Roy Senior Tech
--











Number P-158100425-14/09/21-733-YR Date (AAAA-MM-JJ) 14/09/2021

Location 122.3 North abutment

Remark Base of abutment concrete broken off.



Number P-158100425-14/09/21-730-YR Date (AAAA-MM-JJ) 14/09/2021

Location 122.3 Chapais North abutment

Remark Signs of under scouring



Inspection Chapais – Summary

125.2 Chapais Subdivision Opawica Lake # 2 DPG, TT, DPG Length 293' Height 36'

Bridge deck in very poor condition. Existing ties on DPG spans are 12" x 12" x13' and on Truss span 12" x 10" x 13'. Walkway and refuge bays required on both sides.

Detailed inspection and load capacity study to determine final condition of the structure.

Pier # 1 requires cleaning and waterproofing. Piers # 2 concrete scaling on surface. To be repaired and waterproofing applied.

The whole bridge needs to be cleaned and brush cutting to be done.

Access closed to Four wheelers and Snowmobiles.




File number	Contract number
125.3 Chapais Subdivision	158100425



Number P-158100425-14/09/21-739-YR Date (AAAA-MM-JJ) 14/09/2021

Location 125.3 Chapais Pier # 2


Remark Concrete spalling. Repair and waterproof



Number	P-158100425-14/09/21-736-YR	Date (AAAA-MM-JJ)	14/09/2021
Location	125.3 Chapais pier # 1		
Remark	Clean and waterproof		



File number	Contract number
125.3 Chapais Subdivision	158100425



Number	P-158100425-14/09/21-741-YR	Date (AAAA-MM-JJ)	14/09/2021
Location	125.3 deck looking South		
Remark	Deck and handrailing in very poor condition		



		, , , , , , , , , , , , , , , , , , , ,
Location 12	125.3 Chapais	
Remark Lo	Looking West	





Number	P-158100425-14/09/21-747-YR	Date (AAAA-MM-JJ)	14/09/2021
Location	125.3 Looking East		
Remark	Needs cleaning and brush cutting		

Number	Date (AAAA-MM-JJ)
Location	
Remark	



Inspection Chapais – Summary

141.7 Chapais Subdivision Ross river 13 Timber spans, length 190' height 20'

Bridge is now being used on a backroad with regular traffic including trucks.

With 10" x 18" stringers and the existing condition of the bridge, this structures will not meet new standard and needs to be replaced.

This bridge could remain in use for regular traffic and a new railway bridge could be built at a different location.

It would be recommended to replace with 2 90' DPGs with 2 new abutments and 1 pier.

Railing on deck of this bridge is missing sections and in poor condition. Should be repaired ASAP for traffic safety.

Borehole locations. Location # 1 N-49 41470 min W-75 22096 min

Location # 2 N-49 41471 min. W-75 22080 min

Location # 3 N-49-41472 min W-75 22056 min



File number	Contract number
141.7 Chapais Subdivision	158100425



 Number
 P-158100425-15/09/21-772-YR
 Date (AAAA-MM-JJ)
 15/09/2021

 Location
 141.7 Chapais looking North

 Remark
 Section of curb missing right side

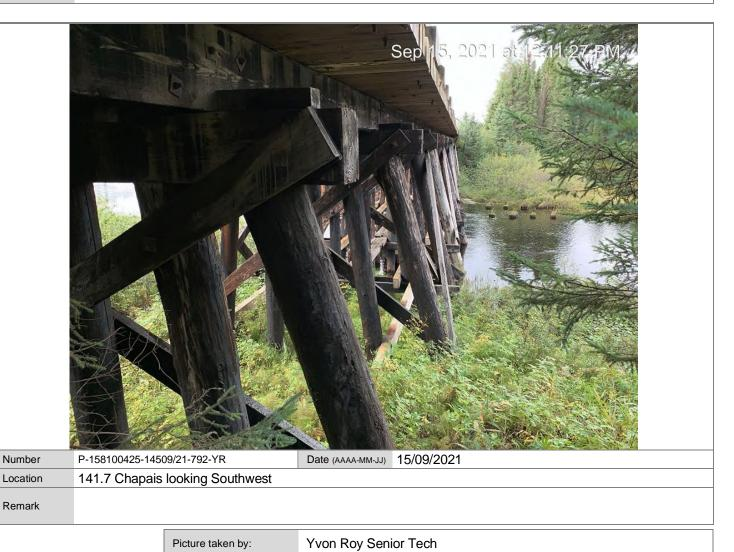


Number	P-158100425-15/09/21-789-YR	Date (AAAA-MM-JJ)	15/09/2021
Location	141.7 Chapais looking south		
Remark	Curb is soft and show signs of rot.		



File number	Contract number
141.7 Chapais Subdivision	158100425








Number

Location

Remark

141.7 Chapais looking west









Number P-158100425-15/09/21-786-YR
Location 141.7 Chapais looking West.

Remark



 Number
 P-158100425-15/09/21-791-YR
 Date (AAAA-MM-JJ)
 15/09/2021

 Location
 141.7 Chapais South end.

 Remark

Picture taken by: Yvon

Yvon Roy Senior Tech





 Number
 P-158100425-15/09/21-791-YR
 Date (AAAA-MM-JJ)
 2021/09/15

 Location
 141.7 Chapais looking south.

Number Date (AAAA-MM-JJ)

Location

Remark



Inspection Chapais – Summary

156.0 Chapais Subdivision. Obotog River 12 BMS Length 313' height 20'

> GPS Location N-49 42944 min W-75 10741 min

Bridge to be demolish due to lack of capacity and general overall poor condition. Most welds all over the entire bridge are deficient and are very poor-quality. Bridge deck and railing in very poor condition. Not even safe to walk across.

Safety barriers should be installed each end of the bridge ASAP for public safety



File number	Contract number
156.0 Chapais Subdivision	158100425




Number	P-158100425-15/09/21-769-YR	Date (AAAA-MM-JJ)	15/09/2021
Location	156.0 Chapais – deck looking south		
Remark	Ties and handrailing in bad condition. Barrier should be installed both ends for public safety.		



Number	P-158100425-14/09/21-760-YR	Date (AAAA-MM-JJ)	15/09/2021
Location	156.0 Chapais Est side looking south		
Remark	Accumulation of debris against steel bents		



File number	Contract number
156.0 Chapais Subdivision	158100425



Number P-158100425-15/09/21-643-YR Date (AAAA-MM-JJ) 15/09/2021

Location 156.0 Chapais looking south from west side

Remark



 Number
 P-158100425-15/09/21-765-YR
 Date (AAAA-MM-JJ)
 15/09/2021

 Location
 156.0 Chapais

 Remark
 Poor weld quality





 Number
 P-158100425-15/09/21-764-YR
 Date (AAAA-MM-JJ)
 15/09/2021

 Location
 156.0 Chapais

 Remark
 Poor weld quality



Number P-158100425-15/09/21-759-YR Date (AAAA-MM-JJ) 15/09/2021

Location 156.0 Chapais

Remark Note corrosion on steel pile at water level





